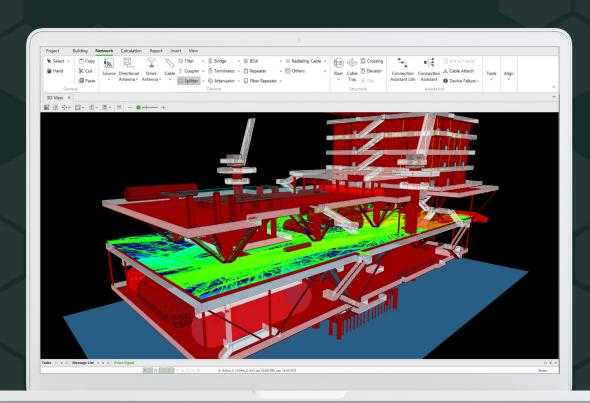


Ranplan Professional

Comprehensive 3D HetNet planning platform for efficient design and optimization of next-generation wireless networks



What is Ranplan Professional?

Ranplan Professional is an advanced 3D modelling and simulation platform that enables the efficient design and optimization of next-generation indoor and outdoor wireless networks.

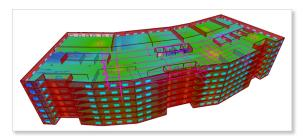
Featuring an intuitive interface and powerful tools, Ranplan Professional ensures precise network planning, enhances productivity, reduces CAPEX/ OPEX, and accelerates network deployment, resulting in robust and reliable network performance.


Key Benefits

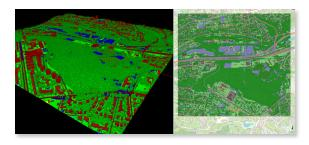
- Comprehensive 3D structure modelling.
- Advanced HetNet design capabilities.
- 3D RF propagation simulations.
- Design automation and optimization.
- Customizable reporting.

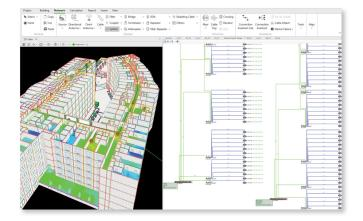
Comprehensive 3D Modelling

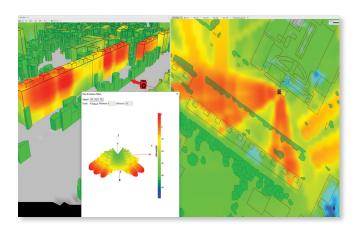
- Import BIM Files: Seamlessly import 3D building models from any BIM (Building Information Modelling) authoring software.
- Import LiDAR Scans: Model 3D buildings and structures by importing IFC files from the Metaroom ® App.
- Smart CAD Extract: Automatically convert 2D/3D CAD files into rendered 3D building models.
- Manual 3D Modelling: Create comprehensive 3D models (stadiums, tunnels, stairwells, campuses) using intuitive tools.
- Import 3D Mesh Files: Accurately model structures such as curved rooftops, tunnels, and pillars by importing 3D mesh files.
- Intelligent Floor Plan Recognition (IFR): Convert background images into 3D vector building models.
- Attribute Exact Building Information: Precisely attribute building materials of walls, doors, windows, and interior objects to characterize their frequency properties.
- Direct Geographic Information Imports: Accelerate outdoor environment modelling by directly importing geographic information (buildings, terrain, foliage, and clutter) from all major Geographic Information Systems.











System Planning and Evaluation

Precisely plan wireless networks that deliver reliable signal coverage, capacity and low latency.

- Multi-System Planning: In-building and outdoor systems, including Active/Passive DAS, small cells, DU/RU, O-RAN, vRAN, WLAN, Macro and Micro.
- Multi-Technology Support: 5G NR, 4G, 3G, 2G, TETRA, PMR, DMR, P25, IoT, Wi-Fi (including Wi-Fi 7).
- MIMO Modelling: Evaluate the uplink and downlink of 2x2, 4x4, 8x8 antennas.
- Massive MIMO and Beamforming Modelling: Configure advanced antenna arrays in 2D and 3D.
- Cable Planning: Multi-strand fibre, coaxial, radiating and jumper cables.
- Evaluate Network Performance: Compare technologies, configurations and combinations of vendor devices before purchasing or deploying.
- ROI Measurement: Use results to measure Return On Investment (ROI) and decide which solution delivers a cost-effective network that meets coverage, capacity, and other KPI performance requirements.

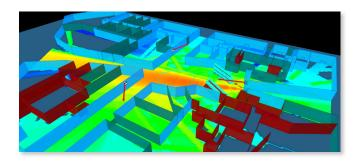


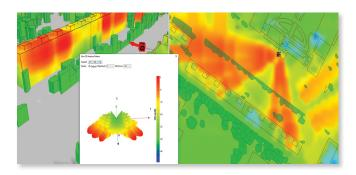


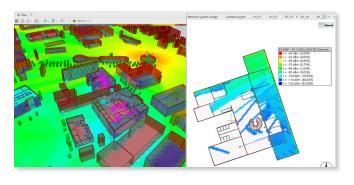
Network Optimization and Automation

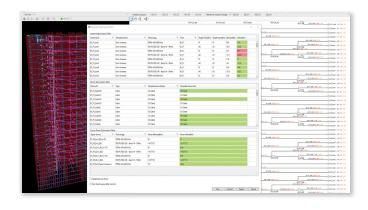
Intelligent algorithms recommend and automatically apply design changes, enhancing network performance before procuring or deploying equipment.

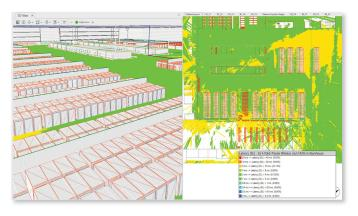
- Intelligent Cell/Antenna Optimization (ICO/IAO)/ Automatic Cell Optimizer (ACO): Automatically fine-tune the location, number, transmit power, and antenna configuration to achieve KPIs.
- Intelligent Topology Optimization (ITO)/Automatic **Topology Optimizer (ATO):** Efficiently create optimal network topology by optimizing cable routes.
- Automatic Power Sharing (APS): Automatically balance the power sharing between operators and systems.
- Intelligent Network Profiler (INP): Preset network system measurements (signal strength, coverage, leakage) to analyze performance and optimize design.
- Intelligent Frequency Optimization (IFO): Optimize channel allocation and transmission power to each Wi-Fi Access Point based on interference and coverage prediction.











3D Network Simulations

The true 3D ray-tracing, ray-launching propagation engine, Ranplan Maxwell generates realistic indoor and/or outdoor network coverage, capacity, latency and reliability simulations to predict and determine the quality of service.

- 3D Coverage Prediction: Advanced calculation accuracy to represent all connected devices in their modelled indoor and outdoor environment.
- Dynamic 3D Capacity Simulation: Simulates network capacity based on actual traffic patterns to predict real-world performance.
- Body Loss Zones: Incorporate the impact of human bodies by defining specific zones within venues, enhancing prediction accuracy.
- Advanced Antenna Support: Includes beam selection and beamforming interference calculations for 2D/3D Massive MIMO antennas, and models Reconfigurable Intelligent Surfaces (RIS) for network optimization.
- Field Measurement Calibration: Ensures simulations align with real-world network measurements.
- Energy Consumption Simulations: Conducts detailed simulations with various distribution profiles to assess and optimize energy efficiency.

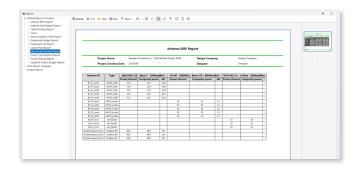


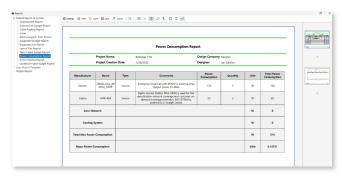


Customisable and Powerful Reporting

Monitor and track project progress using the customizable and automatically populated reports, ensuring designs are delivered on time, within budget and meet all KPIs.

- Quick Access to Project Information: Easily present information to customers and deployment teams.
- One-Click Reporting: Available in multiple languages.
- Reporting Templates: Includes Equipment, Cable Routing, Layout Plan, Antenna EIRP, Floor Equipment Statistics, Power Consumption, and Budget Reporting.
- Real-Time Project Costs Reporting: Project Budget Report, Antenna Link Budget Report, and more.
- Project Compliance Reports: EMF Compliance Report.
- High Resolution PDF Printing: Network System Design and Floor Layout Design, among others.





Technical Specifications

Minimum hardware requirements

Processor: Core i5 6th Generation. 2.0 GHz Operating System: Windows 10 (64bit)

Memory: 8GB

Hard Disk Space: 50GB **Display:** 1024 x 768

Recommended hardware requirements

Processor: Core i7 7th Generation, 3.0 GHz Operating System: Windows 10 (64bit) **Memory:** 16GB for medium projects / 32GB for complex projects

Hard Disk Space: SSD with minimum 100GB

For Stadiums: minimum 200GB For HetNet projects: minimum 300GB

Display: 1920 x 1080

GPU: RTX graphic cards 3070 or above are recommended, (For AMD CPU we recommend GPU with 4GB+ RAM)

API: OpenGL, OpenCL 1.2 or higher Cloud/Virtual platforms: Microsoft Azure

Wireless Technologies Supported

5G NR Sub-6GHz and mmWave

4G systems (3GPP Release 17) LTE/LTE-A

3G systems HSPA/HSPA+/WCDMA/1xEV-DO/TD-SCDMA

2G systems GSM/CDMA/EDGE/GPRS/TDMA

Public safety systems P25/PMR/DMR/LMR/TED/TETRA

IoT systems LoRa/eMTC/NB_IoT/SIGFOX Wi-Fi (IEEE 802.11b/n/g/j/ac/ad/ax/be)

About Ranplan Wireless

Ranplan Wireless pioneer software solutions for the design, optimization and simulation of in-building and urban outdoor wireless networks. Our open platform, intelligent automation and 3D ray-tracing simulations streamline the network planning process, expertly identifying potential issues and optimizing network performance for reliable connectivity. This results in an unparalleled quality of service, ensuring seamless and efficient wireless communication for end-users and business operations.



